



MAKING THE GRADE HIGH GRADE GOLD DISCOVERIES IN QUEBEC

TSXV: AMX OTCQX: AMXEF

FRA: MX0

April 2024

FORWARD-LOOKING STATEMENT

The purpose of this presentation is to provide general corporate information about Amex's activities current as of February 18, 2023. The information is given in summary form and does not intend to be complete; readers are urged to review the Company's full disclosure record available at www.sedar.com. Information provided in this presentation, is strictly for informational purposes and should not be considered as advice or a recommendation to investors or potential investors in relation to purchasing, holding or selling of Amex's securities.

FORWARD-LOOKING STATEMENT

This presentation contains "forward looking information" within the meaning of applicable Canadian securities laws, including statements regarding the future financial or operating performance of the Company, the planned exploration programs, continued positive drill results, the defining of new targets and mineralized zones, the prospective mineralization of the property, the preparation of a 43-101 compliant resources estimate on the property, the Company having the available funds and the general metals/gold market. Forward-looking information can also be identified by the words "may", "would", "could", "should", "will", "intend", "plan", "anticipate", "believe", "estimate", "expect" or similar expressions.

Investors are cautioned that forward-looking information is not based on historical facts but instead reflect Amex's management expectations concerning future results or events based on the opinions and assumptions of management considered reasonable at the date the statements are made. Although Amex believes that the expectations are reasonable, such information involves risks and uncertainties and undue reliance should not be placed on such information, as unknown and unpredictable factors could have material adverse effects on future results, performance, or achievements. Among the key factors that could cause actual results to differ materially from those projected in the forward-looking information are the following: general business, economic, competitive, geopolitical and social uncertainties; the actual results of current exploration activities; unforeseen expenses, the reinstatement of confinement and related government measures and guidelines in dealing with the Covid-19 pandemic, labour shortages, equipment shortages and interruptions in the supply chains, changes in general economic, business and political conditions, including changes in the financial markets; changes in applicable laws, environmental matters; and compliance with extensive government regulation; and other risks of the mining industry. Although the Company has attempted to identify important factors that could cause actual results to differ materially from those contained in forward-looking information, there may be other factors that cause results not to be as anticipated, estimated or intended. The Company does not undertake to update any forward-looking information, except in accordance with applicable securities laws.

In addition, readers are cautioned that exploration results that include drill results on wide spacings may not be indicative of the occurrence of a mineral deposit, such results do not provide assurance that further work will establish sufficient grade, continuity, metallurgical characteristics and economic potential to be classed as a category of mineral resource; and, the potential quantities and grades of drilling targets are conceptual in nature and, there has been insufficient exploration to define a mineral resource, and it is uncertain if further exploration will result in the targets being delineated as mineral resources.



QUALIFIED PERSON AND THIRD-PARTY DATA

QUALIFIED PERSON

Jérôme Augustin P.Geo. Ph.D., (OGQ 2134), Independent Qualified Person as defined by Canadian NI 43-101 standards, has reviewed and approved the geological information reported. The drilling campaign and the quality control program have been planned and supervised by Jérôme Augustin.

QUALITY ASSURANCE & QUALITY CONTROL

The quality assurance and quality control protocols include insertion of blank or standard samples every 10 samples on average, in addition to the regular insertion of blank, duplicate, and standard samples accredited by Laboratoire Expert or ALS Canada Ltd. during the analytical process.

- For all analyses targeting gold mineralization, gold values are estimated by fire assay with finish by atomic absorption. Values over 3 ppm Au are reanalyzed by fire assay with finish by gravimetry by Laboratoire Expert Inc, Rouyn-Noranda. Samples containing visible gold mineralization are analyzed by metallic sieve. For additional quality assurance and quality control, all samples were crushed to 90% less than 2 mm prior to pulverization, in order to homogenize samples which may contain coarse gold.
- For analyses targeting VMS mineralization, zinc, copper and silver values are estimated by four acid digestion multi-elements Inductively Coupled Plasma Atomic Emission Spectroscopy (ICP-AES), ME-ICP61 at ALS Canada Ltd. Zinc values over 1%, copper values over 1%, and silver values over 100 g/t are estimated by four acid digestion ICP-AES, OG62. Gold values are estimated by fire assay with atomic absorption finish.

THIRD-PARTY DATA

Certain information in this presentation regarding the presence of mineral deposits, the grades and the size of such deposits is based on information that has been obtained from publicly available information and industry reports. Such reports generally state that the information contained therein has been obtained from sources believed to be reliable, but the accuracy or completeness of such information is not guaranteed. We have not independently verified or cannot guarantee the accuracy or completeness of that information and investors should use caution in placing reliance on such information. Results from other projects are provided for information purposes only and are not indicative of the results that may be obtained from the Company's properties.

NON IFRS MEASUREMENTS

This presentation refers to "All in drilling Cost" and "Cash on hand". These financial performance measures have no standardized meaning under International Financial Reporting Standards ("IFRS") and are therefore unlikely to be comparable to similar measures presented by other issuers. Management uses these measures internally to evaluate the operating performance of Amex and assess performance trends. Management understands that certain investors, and others who follow Amex's performance, also assess performance in this way. This data is intended to provide additional information and should not be considered in isolation or as a substitute for measures of performance prepared in accordance with IFRS. For further detail, refer to Amex's financial statements and Management's Discussion and Analysis for the year ended September 30st, 2021 and three-month period ended.



CORPORATE STRUCTURE & ANALYST COVERAGE



Shares issued	114,928,936
Options	2,225,000
Fully diluted	117,153,936
Market capitalization	~\$168 Million

Analyst Coverage





Philip Ker, PI Financial



Rabi Nizami, National Bank



Ryan Hanley, Laurentian Bank









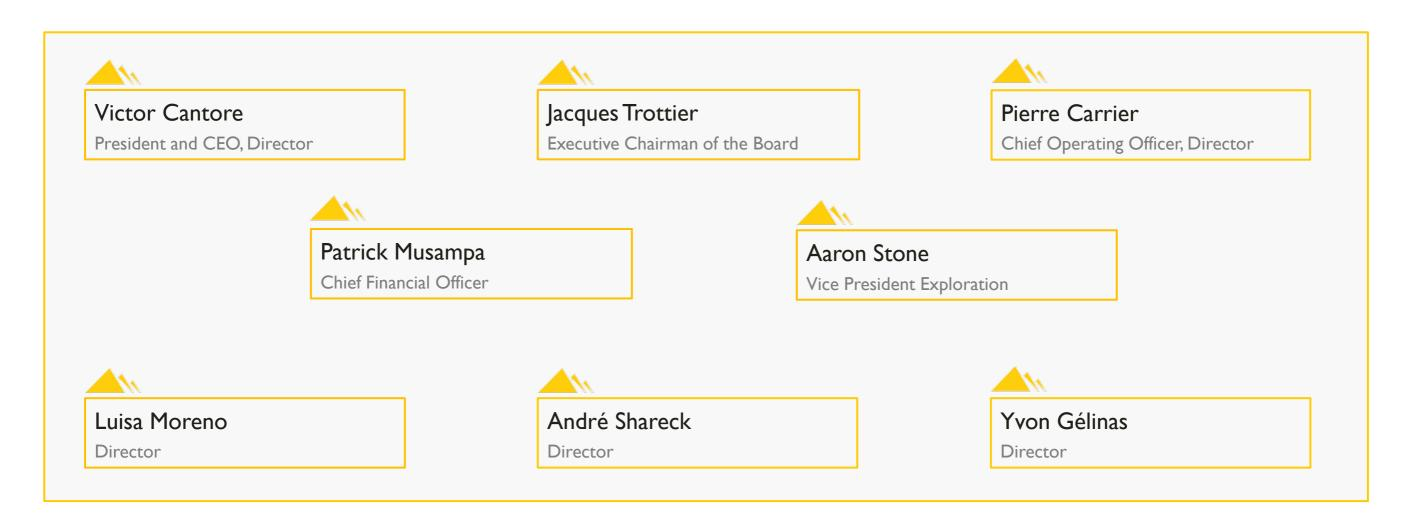


- Strategic Investment by Eldorado Gold (for approximately a 9.9% ownership interest)
- ➤ Non-brokered charity flow-through private placement aggregate gross proceeds \$26.65M

> Eldorado brings considerable expertise as a high-grade, low-cost gold producer in the Abitibi



MANAGEMENT AND BOARD OF DIRECTORS



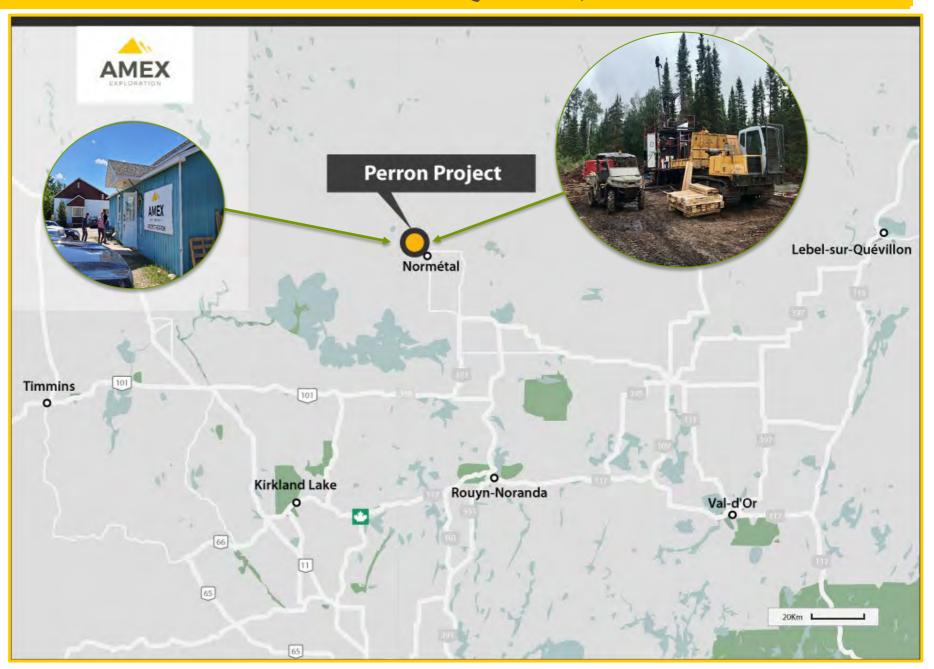


FLAG-SHIP PROPERTY LOCATION - QUEBEC, CANADA

The 100% owned Perron Project consists of 117 contiguous claims covering 4,518 hectares

> The project is well-serviced by existing infrastructure, on a year-round road, 10 minutes from an airport and just outside the town of Normétal (~8 km).

~110 kilometres north of Rouyn-Noranda, Quebec

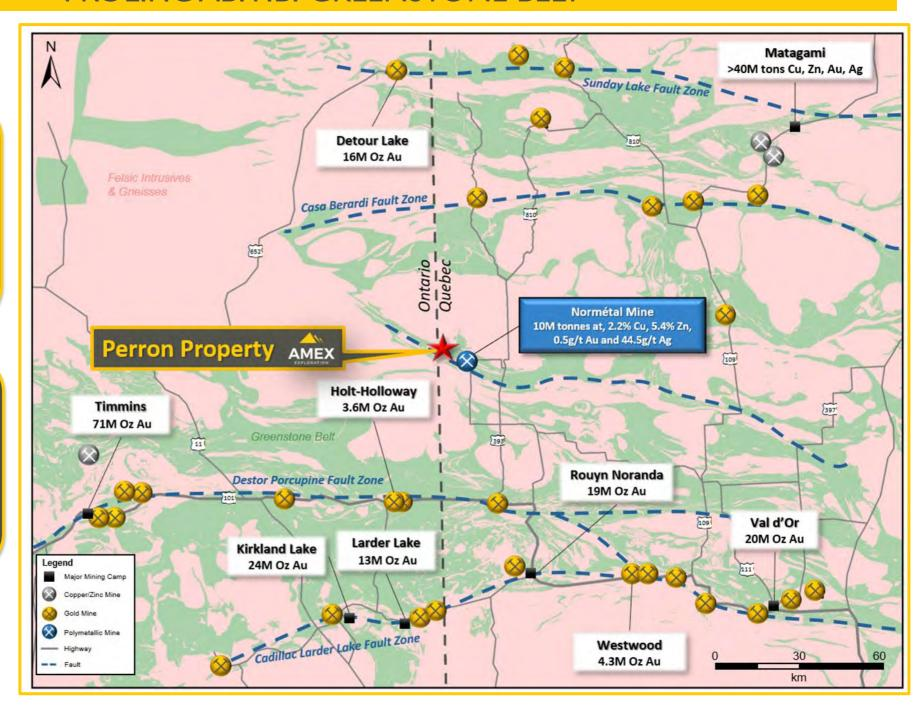




PROLIFIC ABITIBI GREENSTONE BELT

During its operation, the
 Normétal mine produced 10
 Mt at 2.25% copper, 5.4% zinc,
 0.5 g/t Au and 44.5 g/t Ag

The project is in close proximity to a number of major gold producers' milling operations.

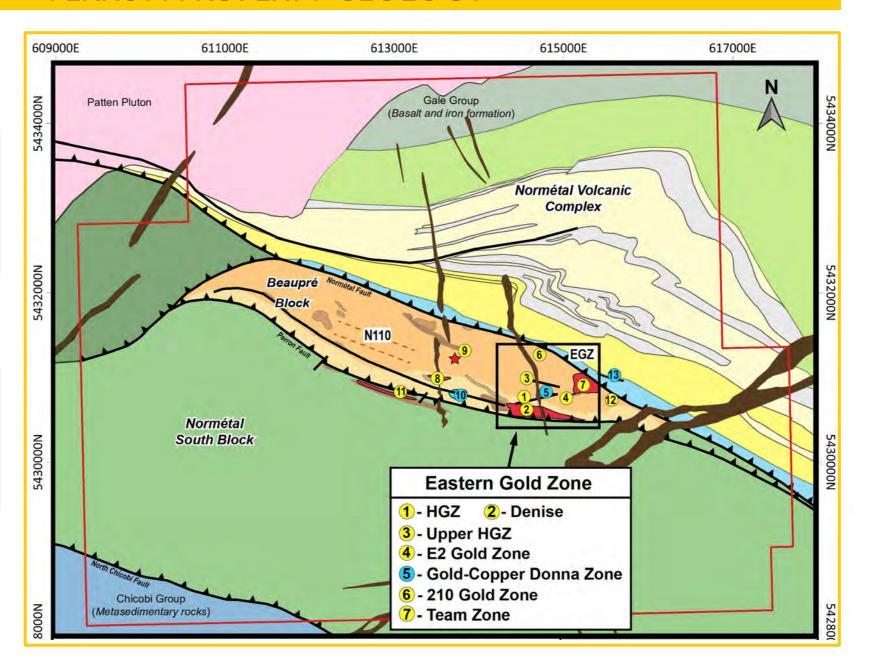




PERRON PROPERTY GEOLOGY

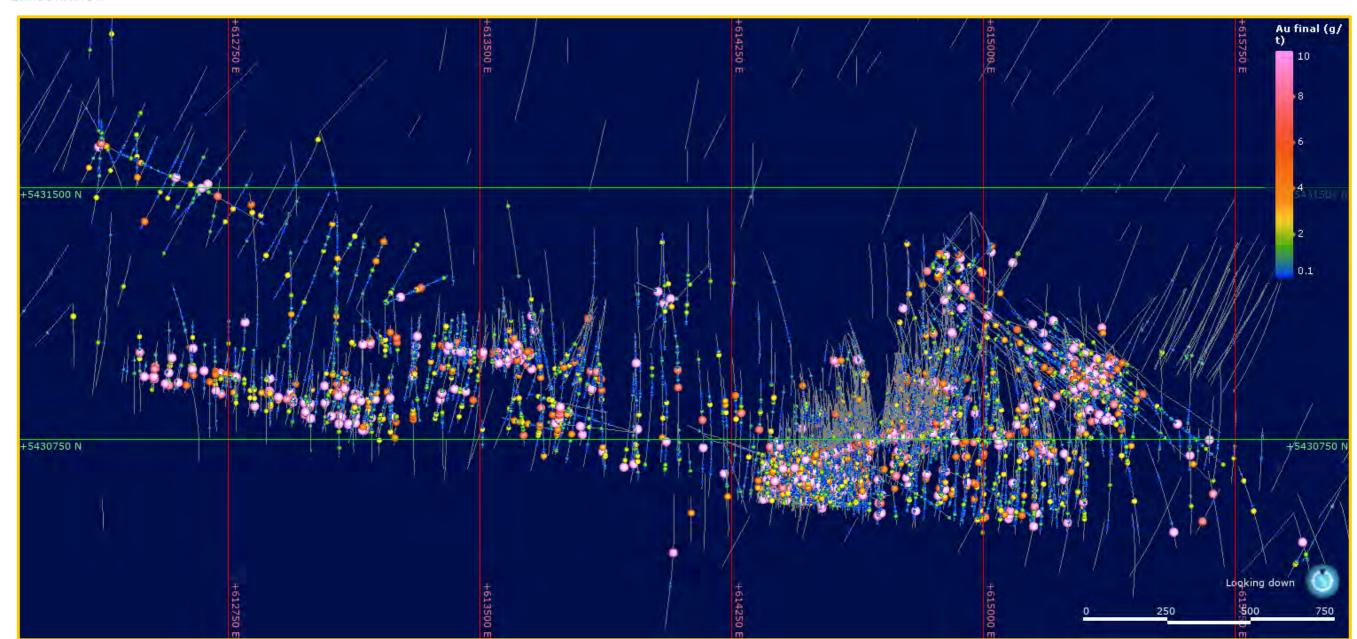
A number of significant gold zones and VMS discoveries have been made at Perron that stretch over a 4 km strike

The project hosts the potential for bulk-tonnage open pit and high-grade gold underground mining.



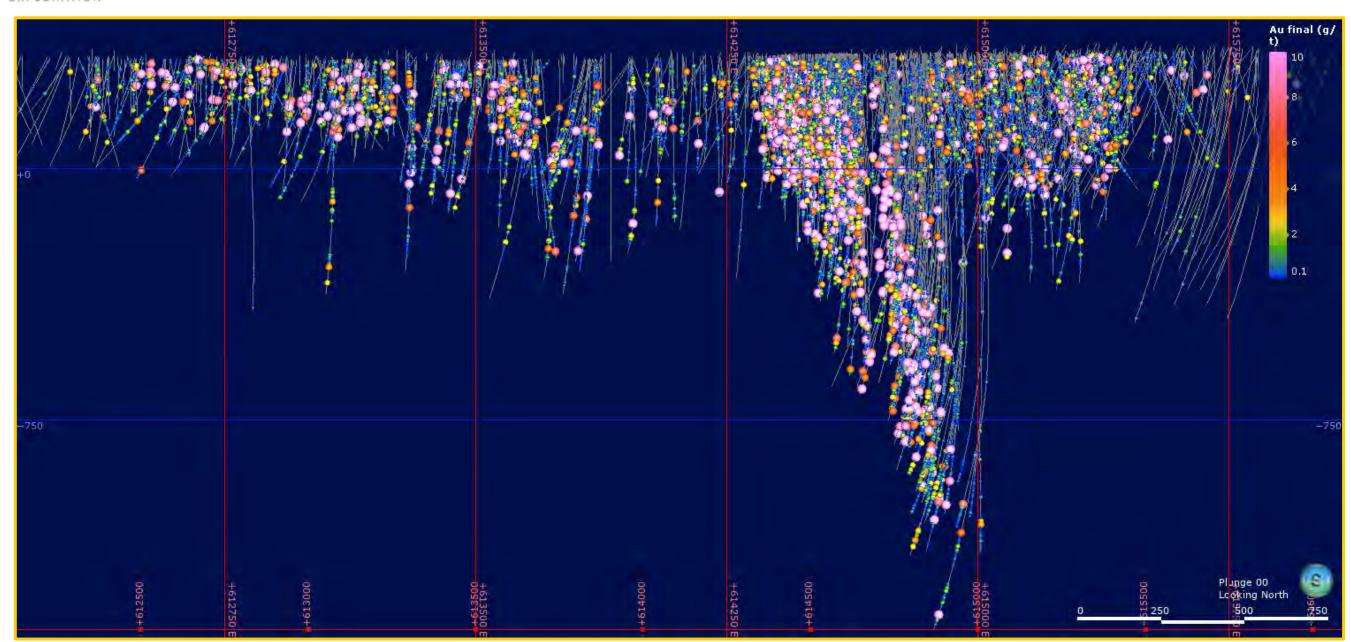


PERRON PROJECT – MINERALIZED SYSTEM – PLAN VIEW



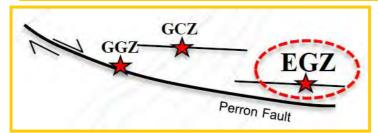


PERRON PROJECT – MINERALIZED SYSTEM - LONGITUDINAL



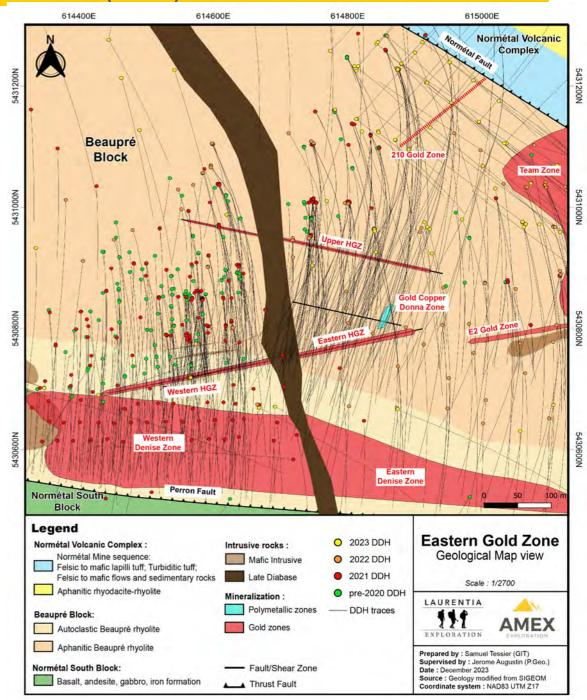


EASTERN GOLD ZONE (EGZ)



- Several parallel mineralized zones
- Denise Zone + High Grade Zone
- Open in all directions ALONG STRIKE AND AT DEPTH

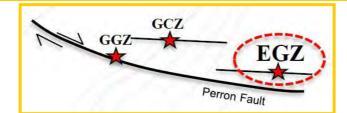






EASTERN GOLD ZONE

High Grade Zone

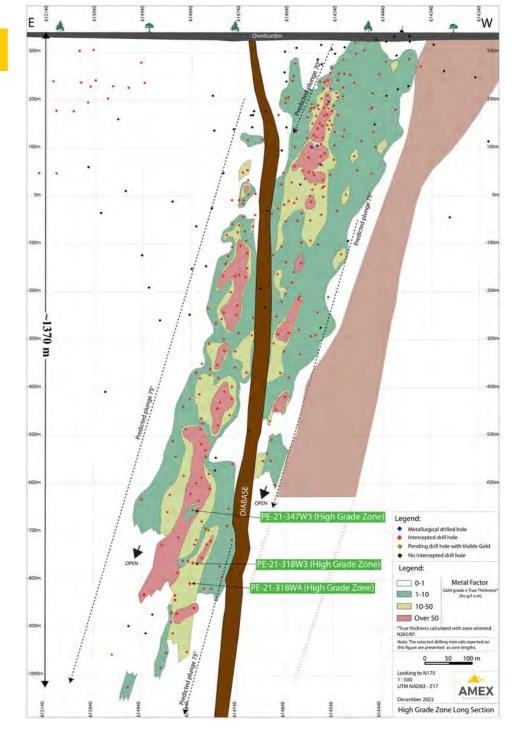


Highlights from the deeper (eastern) High Grade Zone include:

- 35.89 g/t Au over 6.75 m in hole PE-21-404W2
- 102.07 g/t Au over 6.10 m in hole PE-21-386W1
- 29.62 g/t Au over 8.40 m in hole PE-21-318
- 37.59 g/t Au over 6.20 m in hole PE-21-287
- 17.01 g/t Au over 7.40 m in hole PE-21-360
- 10.21 g/t Au over 7.40 m in hole PE-21-360W1
- 4.46 g/t Au over 15.60 m in hole PE-20-165W2
- 10.25 g/t Au over 6.10 m in hole PE-21-301W1

Highlights from the shallower (western) High Grade Zone include:

- 78.62 g/t Au over 5.90 m in hole PE-21-366W1
- 43.74 g/t Au over 6.80 m in hole PE-21-405
- 84.02 g/t Au over 5.60 m in hole PE-21-391
- 43.74 g/t Au over 6.90 m, in hole PE-21-409
- 76.61 g/t Au over 3.50 m in hole PE-21-383W1
- 36.02 g/t Au over 6.55 m in hole PE-21-392
- 21.75 g/t Au over 14.90 m in hole PE-21-367





EASTERN GOLD ZONE

Denise Zone

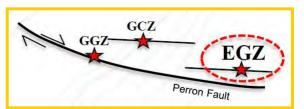
Intersected at least 750 vertical metres of gold mineralization starting from surface across a strike of more than 1 km.

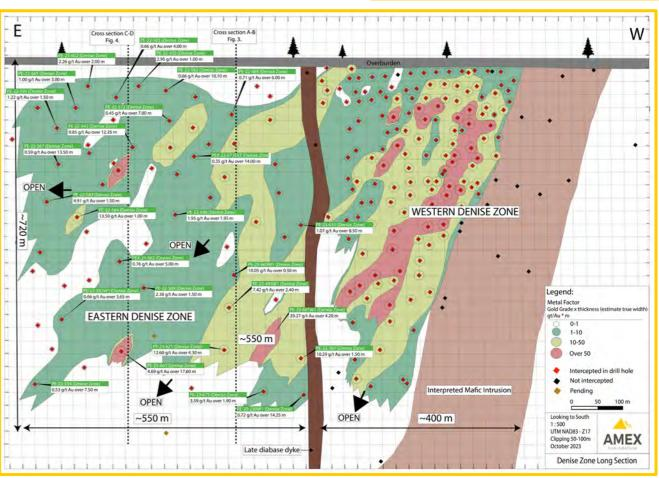
Western Denise

- Hole PE-21-422 intersected 65.00 m of 1.89 g/t Au, including 0.50 m of 197.35 g/t Au
- Hole PE-21-392 intersected 58.50 m of 1.82 g/t Au, including 0.50 m of 177.65 g/t Au
- Hole PE-20-188 intersected 189.40 m of 1.07 g/t Au
- Hole PE-20-54EXT intersected 50.0 m of 2.12 g/t Au
- Hole PE-20-181 intersected 115.60 m of 1.39 g/t Au

Eastern Denise

- Hole PE-22-468 intersected 41.30 m of 0.88 g/t Au, including 14.90 m of 1.50 g/t Au
- Hole PE-22-510 intersected 30.90 m of 11.57 g/t Au, including 0.50 m of 55.08 g/t Au and 0.50 m of 601.47 g/t Au
- Located 50 m to 100 m south and parallel to HGZ





Note: the Denise drill results presented herein represent core length. True width is estimated to be 60-90% of the reported core length. "Metal Factor" calculations in the figure utilize estimated true width.


14



+99% RECOVERY OF GOLD AND SILVER

Multiple coarse grains of gold in PEM-20-001 to PEM-20-003

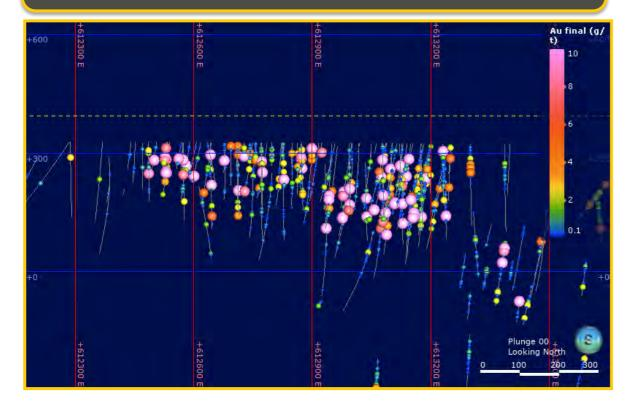
- Metallurgical holes head grade returned
 - 27.70 g/t Au over 11.80 m in PEM-20-001
 - 12.70 g/t Au over 16.60 m in PEM-20-002
 - 5.65 g/t Au over 10.60 m in PEM-20-003
- All three composite samples found to be amenable to gravity and cyanidation circuits, with overall gold recoveries greater than 99%.
- ➤ Of the three composites, gravity circuit returned over 75% of the recovered gold
- Metallurgical work was completed by SGS Canada Inc., a leader in metallurgical and analytical studies
- Currently conducting/planning additional metallurgical tests for Denise, Gratien, Grey Cat, and Team Zone ahead of planned economic studies





GRATIEN GOLD ZONE

- Reinterpretation of historical Perron Property drilling using the Eastern Gold Zone (EGZ) geological model
- High grade corridor identified in the Gratien Gold Zone (GGZ)
- 18,500 m of drilling Gratien and Gray Cat (GCZ)
 completed since July 2019

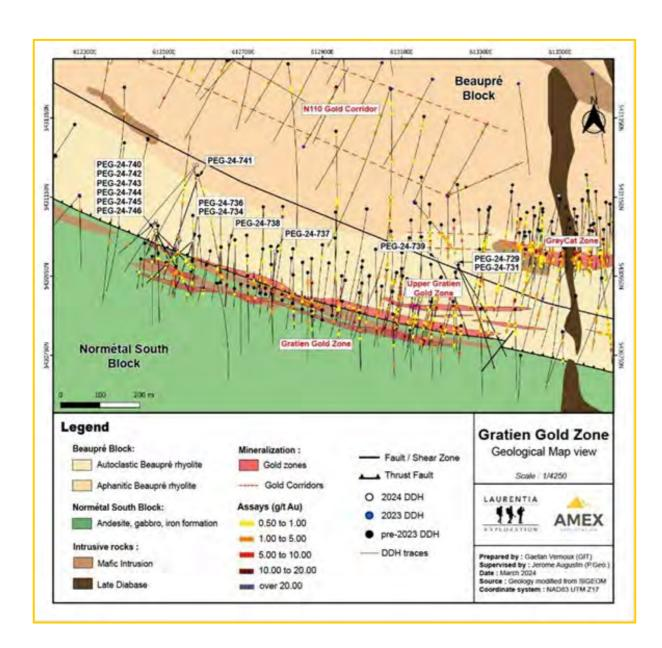


Drill Hole	From (m)	To (m)	Length (m)	Au (g/t)
PEG-19-65	109.40	110.85	1.45	67.52
incl.	109.40	110.20	0.80	4.13
incl.	110.20	110.85	0.65	145.53
PEG-19-66	221.80	226.05	4.25	16.77
incl.	221.80	222.90	1.10	10.94
incl.	222.90	224.00	1.10	11.45
incl.	225	225.50	0.50	12.04
incl.	225.50	226.05	0.55	73.05
PEG-19-68	189.60	194.50	4.9	27.46
incl.	189.60	190.40	0.80	17.52
incl.	191.00	191.60	0.60	33.19
incl.	191.60	192.30	0.70	17.75
incl.	192.30	193.00	0.70	79.44
incl.	193.00	193.80	0.80	17.86
incl.	193.80	194.50	0.70	25.62
PEG-19-88	57.5	58.0	0.50	62.81
PEG-19-89	193.20	207.80	14.60	16.48
Including	202.85	207.80	4.95	47.69
Including	205.10	206.30	1.20	191.48

Note: The Gratien drill results presented above represent core length. True width is estimated to be 65-90% of the reported core length.



GRATIEN GOLD ZONE WESTERN EXTENSION



Best near-surface intercept of 76.69 g/t Au over 3.50 m was found in the western extension of the Gratien orebodies.

March 28, 2024 – Assay Results

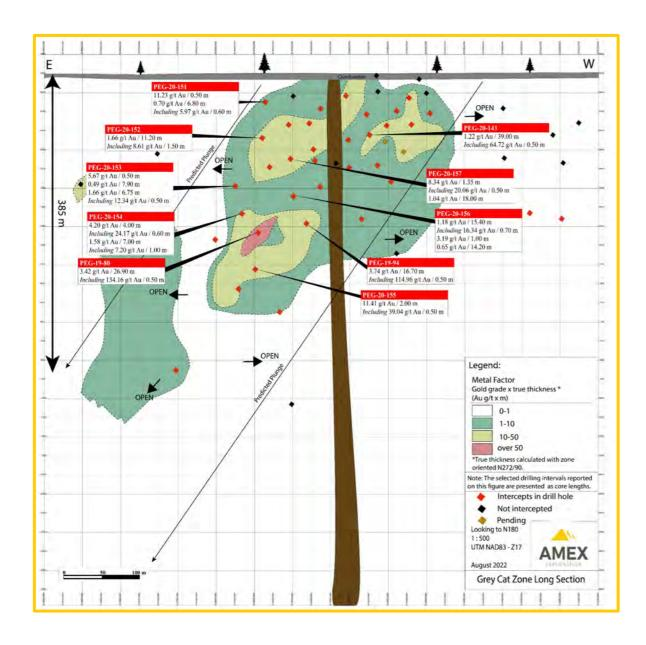
- PEG-24-742 returned 3.50 m of 76.69 g/t Au, including 0.60 m of 431.72 g/t Au at a vertical depth of ~130 m
- PEG-24-738 returned 7.30 m of 8.16 g/t Au, including 0.50 m of 98.17 g/t Au at a vertical depth of ~160 m

February 20, 2024 – Assay Results

- PEG-24-728 returned 3.50 m of 29.00 g/t Au, including 0.50 m of 185.08 g/t Au at a vertical depth of ~120 m
- PEG-24-730 returned 3.00 m of 18.66 g/t Au, including 0.60 m of 76.53 g/t Au at a vertical depth of ~60 m



GREY CAT GOLD ZONE 2019 DRILLING





Hole ID	From (m)	To (m)	Length (m)	Au (g/t)
PEG-19-78	94.00	128.00	34.00	1.89
Including	94.00	101.50	7.50	5.07
Including	117.10	128.00	10.90	2.25
PEG-19-80	243.10	270.00	26.90	3.42
Including	243.10	246.75	3.65	4.70
Including	268.00	270.00	2.00	35.98
PEG-19-82	20.00	48.00	28.00	1.26
Including	22.10	23.20	1.10	17.91
Including	45.20	45.70	0.50	8.27
PEG-19-94	238.00	244.50	6.50	9.39
Including	240.70	241.20	0.50	114.96
PEG-19-103	86.90	89.60	2.70	23.95
Including	87.60	88.30	0.70	91.06

Note: the Grey Cat drill results presented herein represent core length. True width is estimated to be 50-70% of the reported core length.



TEAM ZONE - NEW DISCOVERY

			Core			
Hole ID	From (m)	To (m)	Length (m)	Au g/t	Vertical depth (m)	
PE-22-554*	149.5	313	163.5	1.08	440 += 000	
Including	298.5	307	8.5	7.9	~110 to 230	
PE-22-548*	214	228.5	14.5	6.75		
Including	221	222.5	1.5	26.34	~180 to 250	
Including	224	225.5	1.5	32.6	~160 10 250	
And	276	293	17	1.74		
PE-22-556*	26.25	28.5	2.25	19.04	~20	
PE-22-561*	116	140	24	1.78		
Including	129.5	140	10.5	3.31	~100-125	
PE-22-545*	177.5	184.5	7	2.09		
And	213.5	225.3	11.8	1.07	~150 to 295	
And	249	249.5	0.5	22.1	~150 to 295	
And	365.6	367	1.4	68.66		
PE-22-580	281.1	285	3.9	9.21		
And	322.7	337.1	14.4	0.84		
Including	326.7	330.6	3.9	2.03	~210 to 305	
And	411.4	412.4	1	72.06		
Including	411.4	411.9	0.5	141.82		
PE-22-570	144.5	155	10.5	2.71	400 to 440	
Including	153.5	154	0.5	38.97	~100 to 140	
PE-22-568	152.7	160.9	8.2	4.73	115 to 220	
Including	156.5	157.5	1	27.07	~115 to 220	

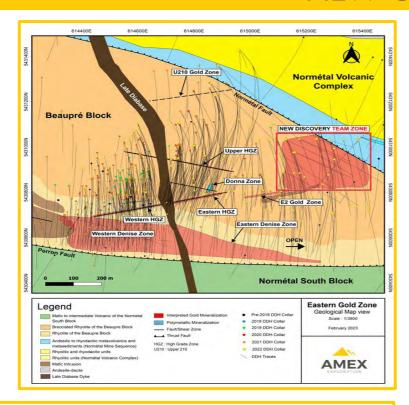
Feam Zone consists of a large-scale mineralized system containing sub-parallel higher-grade shoots dipping to the East. Mineralization occurs as stockwork veins/veinlets.

Note: The drill intervals above are presented in core lengths, as the estimated true width is currently unknown.

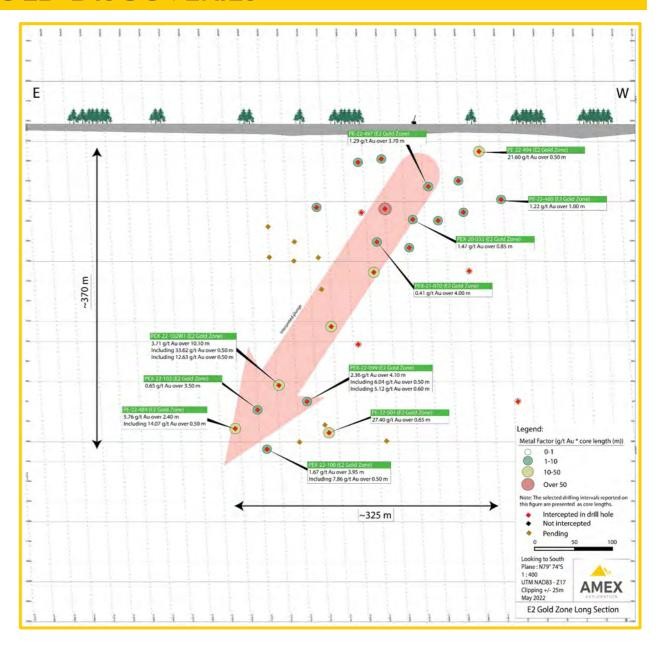


NEW GOLD DISCOVERIES

E2 Gold Zone



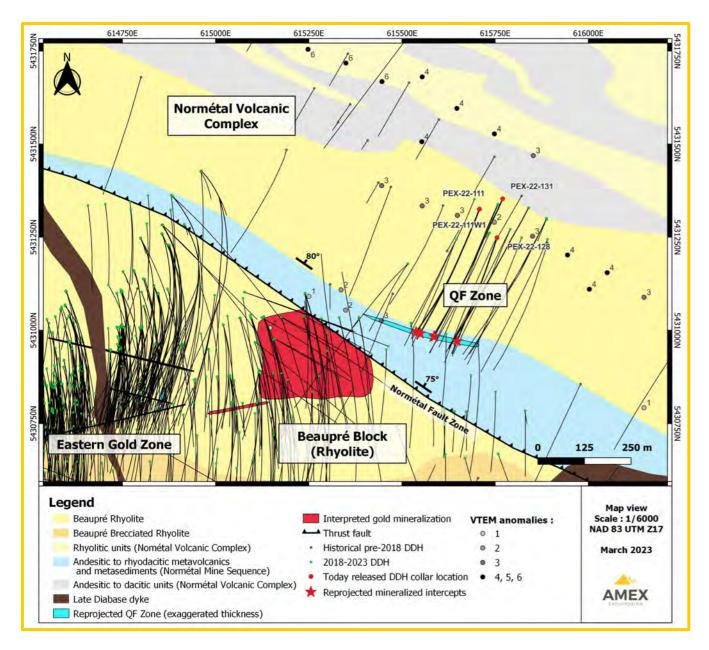
Hole ID	From (m)	To (m)	Length (m)	Au (g/t)	Cu (%)	Zone	Vertical depth
PE-20-210	108.80	112.70	3.90	58.25		210	110m
Including	111.20	111.70	0.50	412.30		Zone	
PE-21-041	288.60	293.70	5.10	31.87		Alizee	200m
PEX-20-034	150.00	163.85	13.85	5.58		E2	135m
PEX-21-066	226.25	234.70	8.45	4.54		EZ	200m
PE-21-318W1	1123.00	1179.00	56.00	1.37	0.25	Donna	950m
Including	1141.50	1156.20	14.70	3.59	0.72	Donna	
PEX-20-003	76.00	109.80	33.80	0.75		E3	75m
PE-20-190	625.00	642.20	17.20	1.01		UHGZ	580m

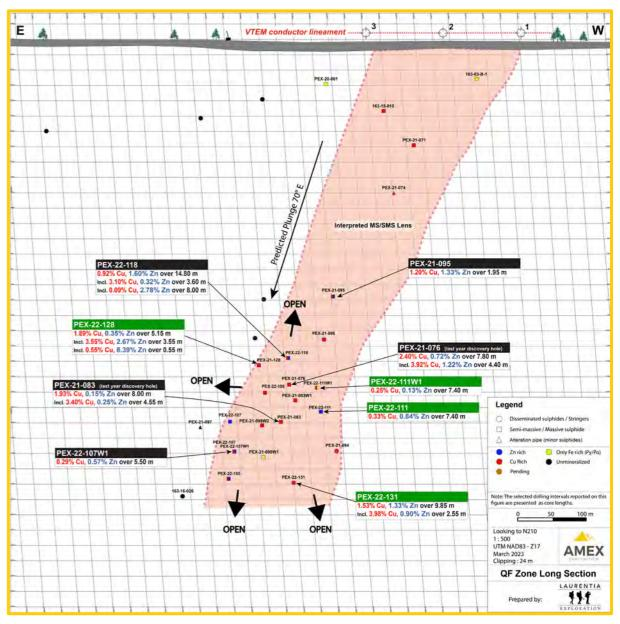


Note: The drill intervals above are presented in core lengths, as the estimated true width is currently unknown.



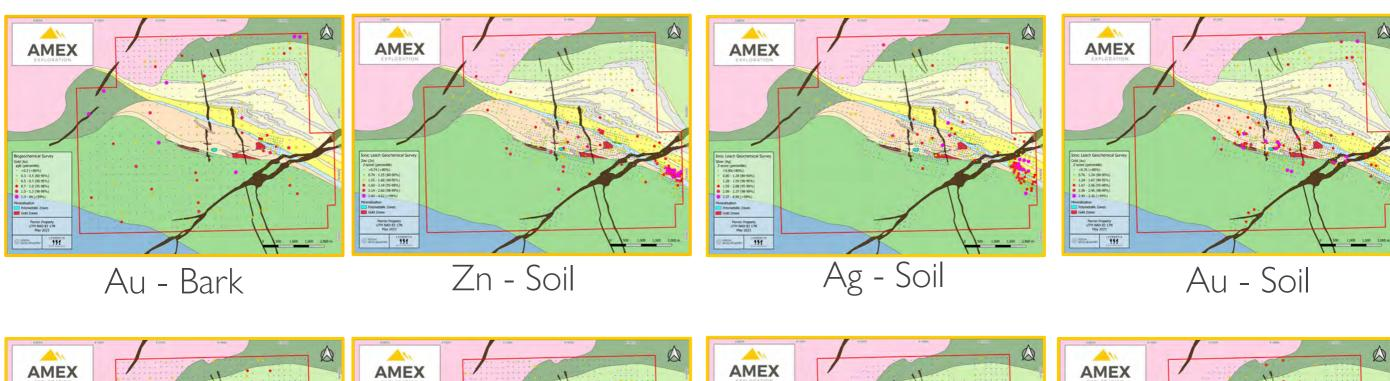
BASE METAL DISCOVERIES

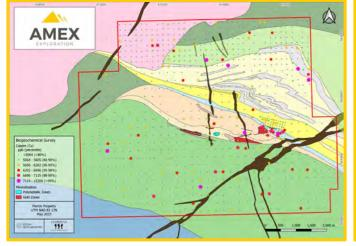




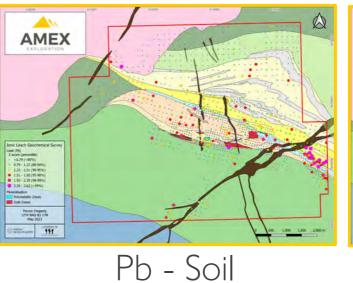


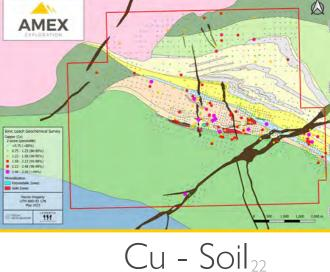
REGIONAL GEOCHEMISTRY - NEW EXPLORATION TARGETS PROPERTY WIDE





Cu - Bark Cd - Bark







FOREST FIRES & LOGGING ROADS – EASTERN GOLD ZONE





NORMÉTAL INFRASTRUCTURE

The Perron gold property is fully road accessible year-round by government-maintained highway and forestry roads and is proximal to power and water services





CORPORATE OBJECTIVES

- Define Team Zone from surface to ~450 m at 50 m centres
- Expand Gratien and Grey Cat Gold Zones to west and depth
- VMS drilling on new eastern target and QF Zone
- Continue drilling N110 gold corridor for HGZ-type shoots
- Expand on Denise Zone & infill as required
- Infill HGZ as required
- Continued surface geochemistry program
- Resource Estimate Targeting Q1 2024
- Engineering, economic, & environmental studies Targeting Q2
 2024
- Expand executive team with development/mining focus

TSXV: AMX

www.amexexploration.com